

Digital Kenyon: Research, Scholarship, and Creative Exchange

Four Valleys Archive

Anthropology

2003

EPV 04-10 Lot Forms 2003

Jonathan Bettin

Follow this and additional works at: https://digital.kenyon.edu/honduras



Part of the Archaeological Anthropology Commons

Recommended Citation

Bettin, Jonathan, "EPV 04-10 Lot Forms 2003" (2003). Four Valleys Archive. Paper 96893. https://digital.kenyon.edu/honduras/96893

This Lot Card is brought to you for free and open access by the Anthropology at Digital Kenyon: Research, Scholarship, and Creative Exchange. It has been accepted for inclusion in Four Valleys Archive by an authorized administrator of Digital Kenyon: Research, Scholarship, and Creative Exchange. For more information, please contact noltj@kenyon.edu.

| SITE 5-01 | | STR. 4/5/5 |
|---------------------------------------|----------------------------|----------------|
| Op. 4/10/1 | Level 1 | Locus |
| Prev. lot Surface | Date July 10/03 | Deposit Sife |
| Next lot 2 | Excavator 198-7 | Dep type Humos |
| Soil type loany sand | Soil Color 10 YR 3/2 | |
| Notes | Drawings Digital Images | |
| Description: 2×2 m possible midden | just south west of STR | |
| tumble | | |

Sketch of Unit (when closed, include initial and final depths and cardinal direction of corners)

(1010,09,1009,93)

(1009,84,1009,74)

(1009,84,1009,74)

Contents: Toba, obsiding bone, Modern Materials

12 diagnostic teranics

13 Modern

14 Modern

15 Modern

16 Sone

16 Sone

16 Sone

17 Modern

18 Sone

19 Sosidian

10 Homely

11 Sone

12 Sone

13 Sone

14 Modern

15 Sone

16 Sone

17 Modern

18 Sone

19 Sone

10 Sone

11 Modern

11 Sone

12 Sone

13 Sone

14 Modern

15 Sone

16 Sone

17 Modern

18 Sone

19 Sone

10 Sone

11 Sone

12 Sone

13 Sone

14 Modern

15 Sone

16 Sone

17 Modern

18 Sone

18 Sone

19 Sone

10 Sone

11 Sone

11 Sone

12 Sone

13 Sone

14 Modern

15 Sone

16 Sone

17 Modern

18 Sone

18 Sone

19 Sone

19 Sone

10 Sone

11 Sone

11 Sone

12 Sone

13 Sone

14 Sone

15 Sone

16 Sone

17 Modern

18 Sone

18 Sone

19 Sone

19 Sone

10 Sone

11 Sone

11 Sone

12 Sone

13 Sone

14 Sone

15 Sone

16 Sone

17 Sone

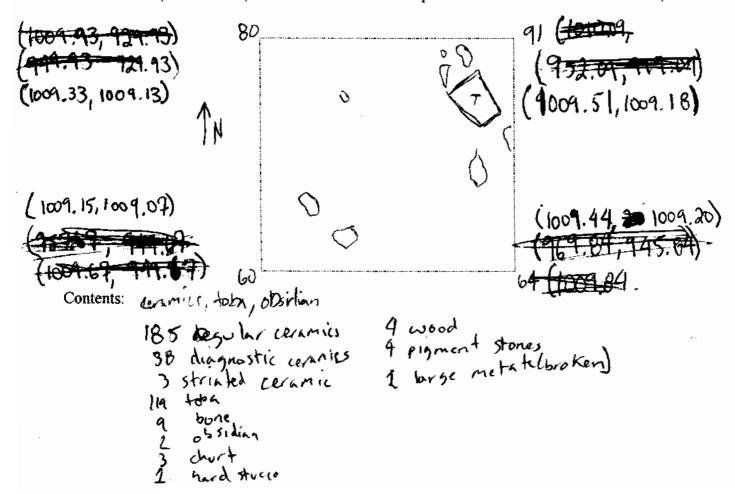
18 Sone

18

| | PAREP LOT CARD | |
|----------------------------|--|--------------------------------|
| SITE01 | | STR. 945 |
| Op. 4/10/2 | Level 2 | Locus |
| Prev. lot | Date July 14, 2003 | Deposit |
| Next lot 3 | Excavator JPB - 7 | Dep type MtV/n |
| Soil type | Soil Color 257 57 | |
| Notes 13,14,15 Photos | 2.57 5/6 Drawings | es |
| Description: | | |
| brange C | found near top and bot | tora una inclar |
| artitacts | found near top and but | in I wone in confer |
| | | |
| | | |
| Sketch of Unit (when close | ed, include initial and final depths and | cardinal direction of corners) |
| ` | 52 | 60 |
| (7215) | 10 | (493.10, 149.13) |
| (1009.57, 1009.) | * | (1009.79, 1009.33) |
| 15 | Jost Dirk | N, |
| | 72, | |
| | | |
| (1009.74, 1009.44) | | (1009.93,1009.51) |
| Contents: 7/4 ~ 1 | 40 | (41-10), Tol. (1) |
| contents: 74 regular | nostic ceranics | (-11:44) 100:304) |
| 53 tob | K | |
| 2 bun | | |
| 5 no | aur | |

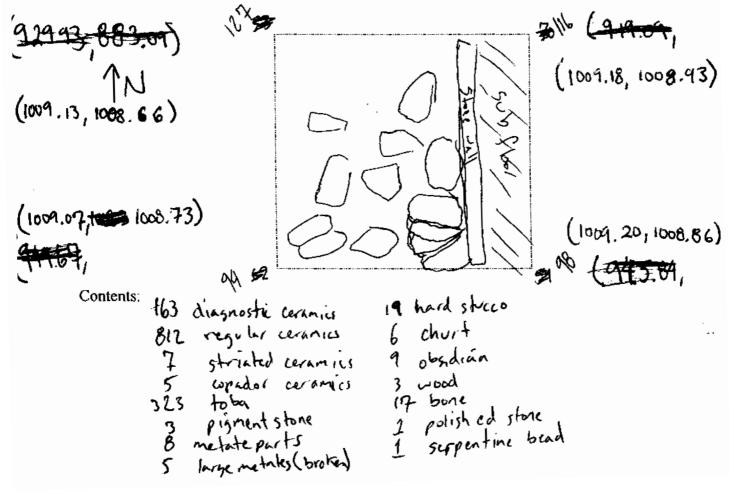
| SITE O1 | | STR. 9,4,5 |
|-------------------------|--------------------------------------|---------------------|
| Op.4/10/3 | Level3 | Locus |
| Prev. lot 2 | Date July 16, 2003 | Deposit over burden |
| Next lot 4 | Excavator JPB - 7 | Dep type Compse |
| Soil type Clay | Soil Color 10 12 4/3 | |
| Notes 15,16 Photos | Drawings + Drawings Digital Images _ | , blocks |
| Description: | of wit sky down | 10 |
| stucco Floor uncovered, | of Band of level | |

Sketch of Unit (when closed, include initial and final depths and cardinal direction of corners)



| PAREP LOT CARD | | |
|---|-------------------------------------|-----------------|
| SITE 9-01 | | str. 9/4/5 |
| Op. 4/10/4 | Level 3 | Locus |
| Prev. lot3 | Date July 18,2003 | Deposit Surface |
| Next lot5 | Excavator JB- 7 | Dep type floor |
| Soil type Cky | Soil Color 10 YR 4/3 | |
| Notes 18, 19, 20, 21 Photos | Drawings flow pla Digital Images | u, toba blocks |
| Description: Uncovering floor completely floor missing in N Low corner wall and subfloor on East side | | |

Sketch of Unit (when closed, include initial and final depths and cardinal direction of corners)



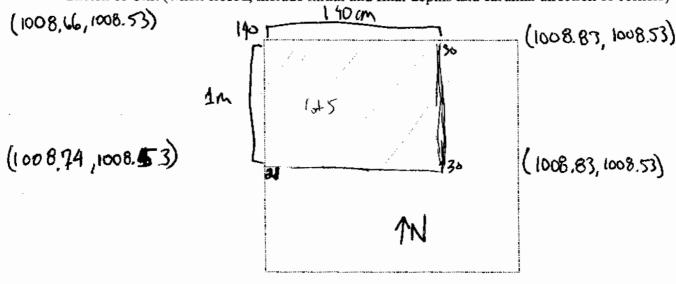
Digital Images

Description: under stone floor 1m x 1.4m north side

Photos

1

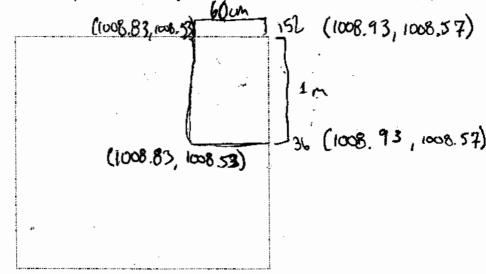
Sketch of Unit (when closed, include initial and final depths and cardinal direction of corners)



Contents: 88 Diagnostic Leramics 4 obsidian
245 regular ceramics 5 metate parts
27 striated Leramics 1 monkey stamp
18 copador ceramics 1 incensario
5 toba 1 worked bone
18 bone 1 ceramic ear

| SITE 5-01 | | STR. |
|---------------------------|----------------------|------------------------|
| Op. 4/10/6 | Level 4 | Locus |
| Prev. lot | Date 114 26,2003 | Deposit refuse |
| Next lot | Excavator JPB 7 | Dep type Subfloor fill |
| Soil type Sonly learn | Soil Color 10 4R 3/3 | |
| Notes 24 Photos | Drawings | |
| Description: Under floor. | | |

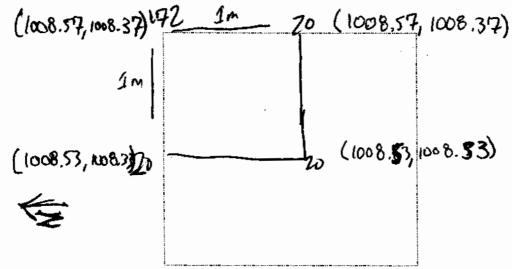
Sketch of Unit (when closed, include initial and final depths and cardinal direction of corners)



| Contents: 46 diagnostic ceramics 207 regular ceramics 7 stricted ceramics | 1 obsidian 1 figurine head 12 metate parts |
|---|--|
| 13 copador ceramics 11 toba 2 hard stucco | |

| | TAME LOT CARD | |
|---------------------|----------------------|--------------------|
| SITE S-01 | | STR. 9,4,5 |
| Op. 4/10/7 | Level 5 | Locus |
| Prev. lot6 | Date July 26,2003 | Deposit_sterite |
| Next lot | Excavator JPB-2 | Dep type Sodimun . |
| Soil type Day | Soil Color 10 ye 5/6 | |
| Notes 24 | Drawings | |
| Photos | Digital Images | W 1-10 |
| Description: # 1x1m | in NE worner. | |
| Sterile | St. | • |
| h-1 - 1 | | |

Sketch of Unit (when closed, include initial and final depths and cardinal direction of corners)



Contents:

Nothing